Period IV

(1) - i. Documents showing the understanding of the Senkaku Islands by the U.S. Forces during the war

A document produced by the U.S. Forces during WWII which included the Senkaku Islands among the Ryukyu Islands

GAZETTEER No.14X RYUKYU RETTO AND NANPO SHOTO

FY2018/P24 November 1944

Overview

This document was prepared (revised) by the U.S. Navy Hydrographic Office in 1944, and is an excerpt of items related to the Ryukyu Islands and Nanpo Islands from the gazetteer for the whole of Japan (*1).

The document shows the target area of this gazetteer in a map of south Japan, depicting Kuba Island (Kobi Sho), Taisho Island (Sekibi Sho), and Uotsuri Island (Uotsuri Shima) as a part of the Ryukyu Islands (RYUKYU RETTO) (Image 1).

The gazetteer contains index by alphabetical order on the location (longitude and latitude) of the places, as well as their characteristics. Kuba and Uotsuri Islands are described as "Island" (Images2, 4: Next page), while Taisho Island is described as "Rock" (Image3: Next page).

The information sources (maps and hydrographic charts) that were used as reference for these places and characteristics are also shown as codes.

*1 This document was found during research in FY2019 in The National Archives of the United Kingdom, in collaboration with the Japan Institute of International Affairs. The cover shows a stamp of receipt by the British Air Ministry, and it is believed that this document, which was prepared by the U.S. Navy Hydrographic Office, was shared with the British Air Force.

> Image1 (Enlarged image of the relevant section(Lists Uotsuri Island, Kuba Island, and Taisho Island))

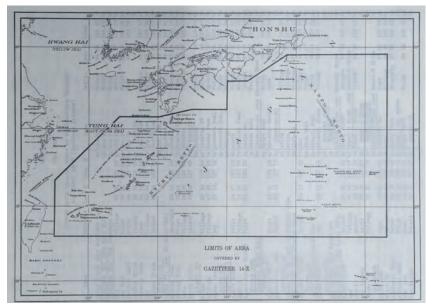
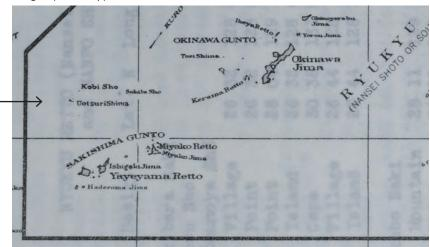


image1 (Area map)



Repository: The National Archives of the United Kingdom Source: Japan Institute of International Affairs

Date Created	November 1944
Author(s) & Editor(s)	U.S. Navy Hydrographic Office
Publisher	U.S. Navy Hydrographic Office
Name of Publication	Gazetteer No. 14X: Ryukyu Retto (Nansli Shoto Southern Islands) (AIR 23/4756)
Language	English
Medium	Paper
Public Access	Available to the public
Repository	The National Archives of the United Kingdom
Reference& Information	Follow the instruction at The National Archives of the United Kingdom

Excerpt [English translation]

(Area map) NANPO SHOTO (SOUTHERN ISLANDS) RYUKYU RETTO (NANSEI SHOTO OR SOUTHWESTERN ISLANDS) Kobi Sho Sekibi Sho **UotsuriShima**



	Kobatake-no-	Si	99,925	- 19 12	1975	zd
	Kobatake-no-Si	-see Kobatal	ceno Saki			zd
\rightarrow	Kobi sho	Island	25 56	123	42	bh
	Kobushi Saki	Point	27 08	142	13	dq

Enlargement of image2 (Kuba Island (Kobi Sho))


Image2 (Place name index: Kuba Island (Kobi Sho))



\rightarrow 2	Sekibi Sho	Rock	25	54	124	34	jo
	Raleigh Rk						jo
5	Sekimon Saki	Point	26	41	142	10	bn
5	Semba Zi -see	Senba Saki					GM

Enlargement of image3 (Taisho Island(Sekibi Sho))
*Raleigh Rk (Raleigh Rock) is English name of Taisho Island

Image3 (Place name index: Taisho Island (Sekibi Sho))



Unteng, Port -see	Unten Ko	28	15	120	53 B	HM
Jotsuri Shima	Island	25	45	123	29	bh
Ura Saki	Point	24	36	124	20	bh
Urabaru	Village	28	17	129	58	be

Enlargement of image4 (Uotsuri Island (Uotsuri Shima))